Title.	Distance	Place	OS Map
Nostell Priory	Variable walks around the grounds	Wakefield	Landranger 104

Nostell Priory was the creation of Sir Rowland Winn in 1733 and built by James Paine.

It sits in 300 acres of parkland divided between working farmland, lakes and walks and stunning gardens including an adventure pla area and an orchard.

The Winn family have lived there for over 300 years and the ancestral home has been added to over the decades, some of the newer buildings having their interiors designed by Robert Adam.

The Priory (not actually a priory) is now under the stewardship of the National Trust and contains many items of artistic and historical value including paintings and a longcase clock.

- Facilities souvenir and gift shop courtyard cafe parking (£3 for non members) children's play area and quiz trail baby changing facilities family activity packs separate parking for disabled approximately 500 metres from the house (not available Saturdays 9 10am) drop off point adapted toilets in both the car park and house map of accessible route level entrance to building with lift to other floors
- Café delicious food in the Courtyard Café. Open daily from 11am 4.30pm freshly prepared food using local, seasonal and sustainably sourced ingredients. Call in for coffee or for lunch or afternoon tea. Also featuring an indoor cafe at both ends of the courtyard.



Picture copyright National Trust and Nostell Priory

- Toilets in both the car park and house
- Paths Path around the house and leading from the car park to the house are tarmac and smooth. Paths around the grounds vary from tarmac to crushed stone. Some are wheelchair suitable but others are not. You an pick up a map from the entrance hut as to thoose areas that are readily accessible.



Tarmac path to house



Crushed stone path in grounds

Picture copyright National Trust and Nostell Priory

- Information Phone number 01924 863892
- Website <a href="https://www.nationaltrust.org.uk/nostell-priory-and-parkland">https://www.nationaltrust.org.uk/nostell-priory-and-parkland</a>

The web site contains copious amounts of useful information regarding opening times, planned activities, what's on, history of the Priory and a host of other subjects.

- **Directions** On the A638 between Wakefield and Upton. Travelling North on the A1 and take the A638 Doncaster Road for 9.6 miles. Travelling South from Wakefield, drive 6.4 miles on the A638
- Places to visit nearby Newmillerdam, Pugneys Country Park, Anglers Country Park and Walton Colliery Nature Park.




Gardens and Orchard




Walk and access gate



Lakeside walk





Lake view

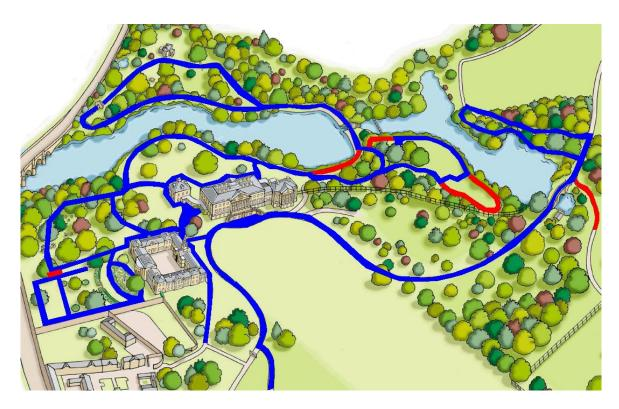
Information board



Library



Location



Mobility Scooter Route
Red Sections are NOT Accessible for Mobility Scooters